Overview of the Memphis District U.S. Army Corps of Engineers

Col. Jeffery Anderson

Commander

Memphis District, USACE

Sept. 19, 2014





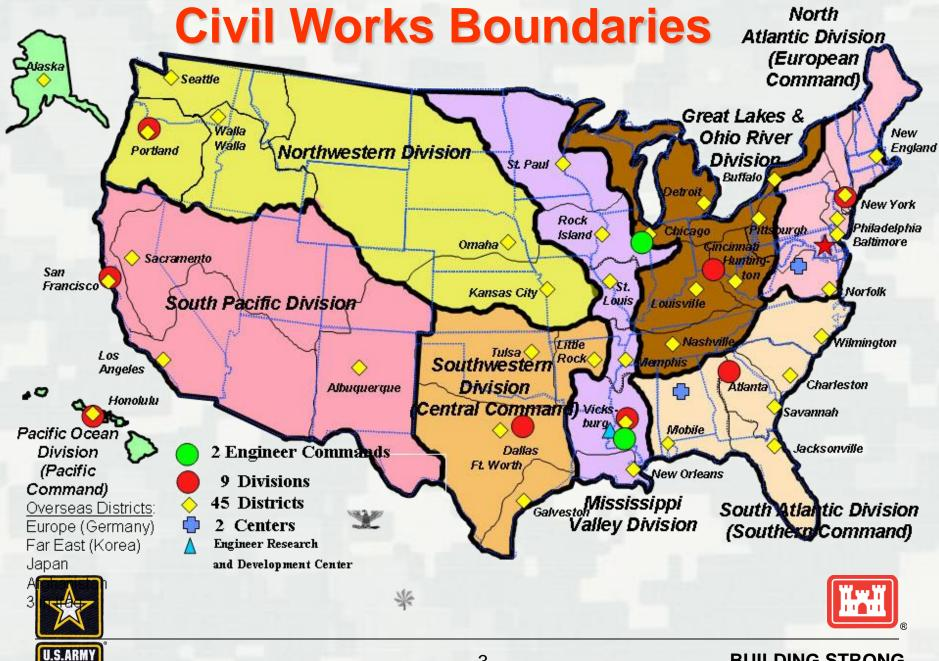
US Army Corps of Engineers
BUILDING STRONG®



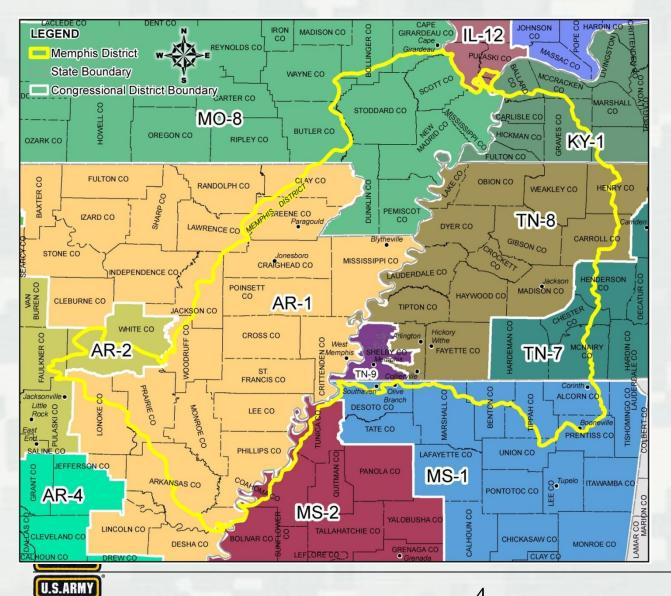








Area of Responsibility



- Portions of 6 States
- 12 Senators
- 10 Congressmen
- 38 Levee/Drainage **Districts**
- 10 Harbors
- 400 Dikes
- 3 Major Pump **Stations**
- St. Francis **Channel System**
- 600 Miles of **Navigation Channel**
- 1,000+ Miles of **Federal Levees**

Bayou Meto Project







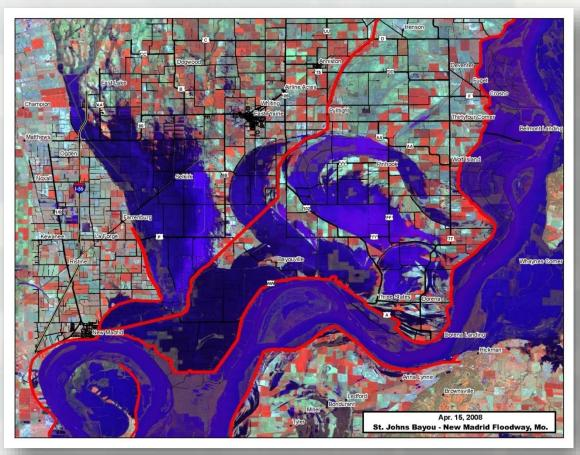
- Clearing & snagging, bank grading began on June 30.
 - Expect to sink 216,000 squares of Articulated Concrete Mattress.
- 7 of 10 harbors to be dredged in fiscal year 2014.
- Estimating 60-90 days mainstem Mississippi River dredging.



Lower Cache River



St. Johns Bayou and New Madrid Floodway Project



- Congressionally authorized project in SE Missouri.
- EIS being finalized.
- Seeking balance between competing socio-economic interests and environmental concerns.







National Water Resource Initiatives



Stay in touch with us via Social Media

